

AGENDA SUPPLEMENT (1)

Meeting: Western Area Planning Committee

Place: Council Chamber - County Hall, Trowbridge BA14 8JN

Date: Wednesday 28 September 2016

Time: 3.00 pm

The Agenda for the above meeting was published on 20 September 2016. Additional documents are now available and are attached to this Agenda Supplement.

Please direct any enquiries on this Agenda to Jessica Croman, of Democratic Services, County Hall, Bythesea Road, Trowbridge, direct line 01225 718262 or email mailto:jessica.croman@wiltshire.gov.uk

Press enquiries to Communications on direct lines (01225)713114/713115.

This Agenda and all the documents referred to within it are available on the Council's website at www.wiltshire.gov.uk

6 Planning Applications (Pages 3 - 94)

Presentation – Planning Applications

DATE OF PUBLICATION: 23 September 2016





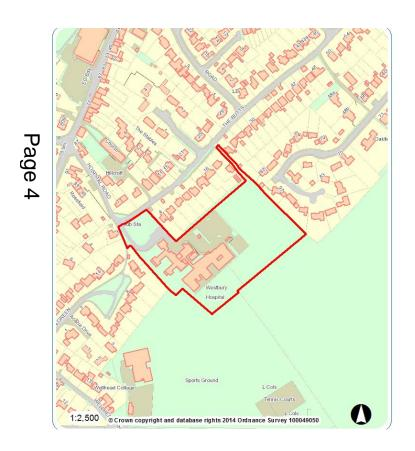
Western Area Planning Committee

28 September 2016

7a) 15/11604/OUT - Westbury and District Hospital The Butts Westbury

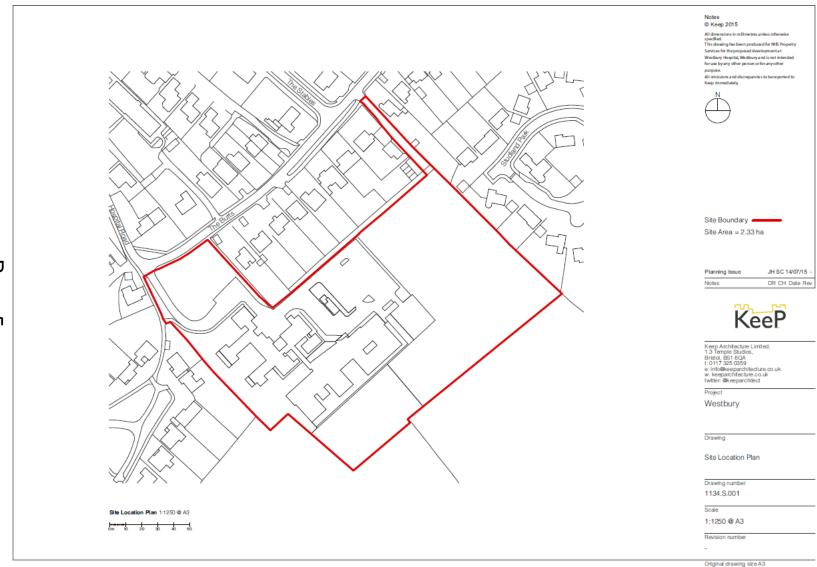
Erection of up to 58 dwellings, public open space and associated access and drainage works

Recommendation Approval





Site Location Plan

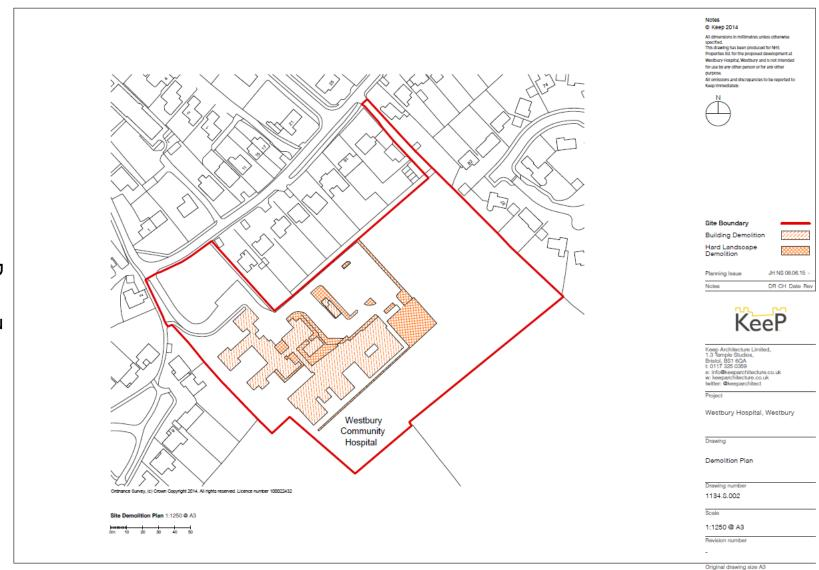


age t

Planning Designations

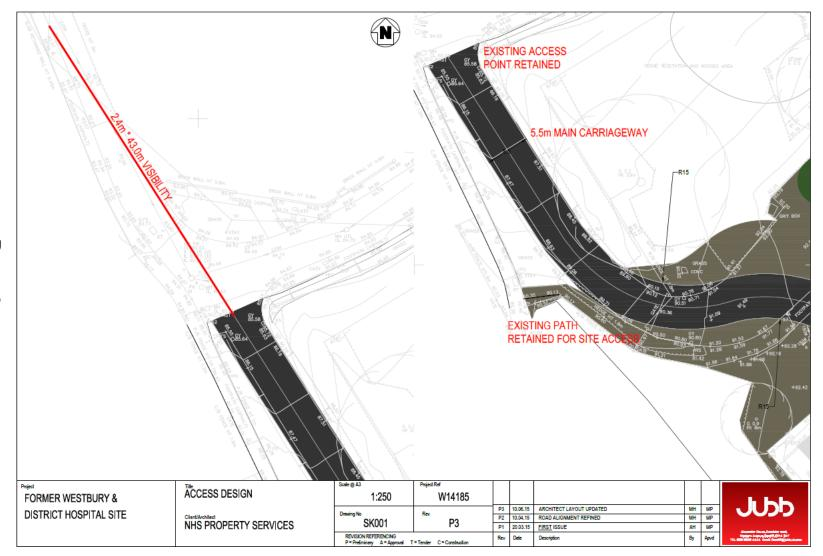


Demolition Plan



age /

Site Entrance Plan



Parameter Plan



Illustrative Master Plan



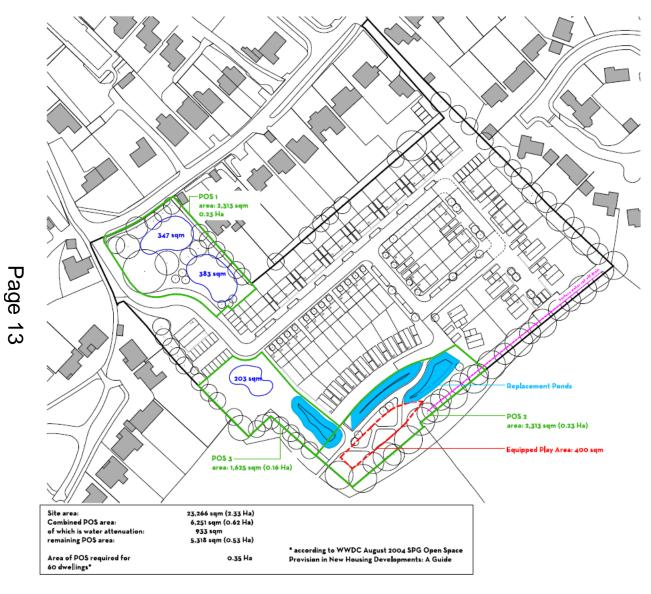
Illustrative Landscape Proposals



House Types



Open Space Provision



| Ĥ | 0m 10m | 50m |
|-------|---|------------|
| Rev | Note | Date |
| - | Issued as draft | 25.01.2016 |
| A | Updated layout | 06.04.2016 |
| В | Updated plan. Reissued for planning | 18.07.2016 |
| С | Updated plan. Reissued for planning | 19.07.2016 |
| D | Replacement ponds coloured Reissued for planning | 21.07.2016 |
| | EENHALGH | |
| | stbury Hospital shire | |
| Open | Space Provision | |
| 023-0 | 002 D | |
| Date | 25.01.2016 | |
| Scale | 1:1000@Å3 | |

Swept Path Analysis



Hospital Road/Leigh Road/A350 Junction



Hospital Road/Leigh Road/A350 Junction



View along A350



Hospital Road, Site Entrance, The Butts




Hospital Road



Site Entrance



The Butts



The Butts junction with Orchard Road



The Butts junction with Orchard Road



View down Orchard Road



View down Orchard Road



Orchard Road



View of the Butts from Orchard Road



Housing types on the Butts




Housing types on the Butts



The Butts




Exit from site







No 12 Leighton Green in Background



Views of an existing overgrown pond to the rear of the old hospital



Hospital with pond in background



View of Hospital site from the saved H13a housing site



View from hospital car park with poplar tree in background



View from carpark towards boundary with properties on the Butts



View over H13a site towards Studland park properties




View from pedestrian access



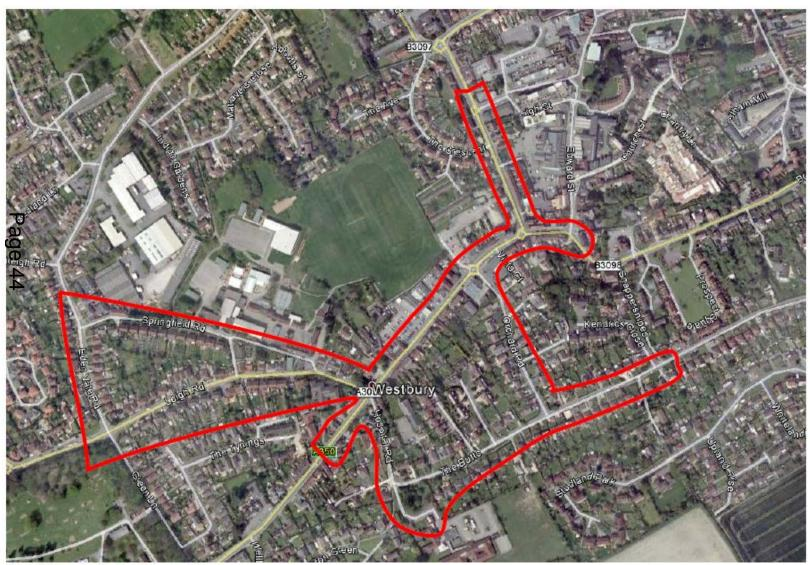
View of No 4 The Butts from Hospital Car Park



View from field behind the site



Accident Data -



Accident Data Enquiry

| U |
|--------|
| Ø |
| Õ |
| Φ |
| 4 |
| () |

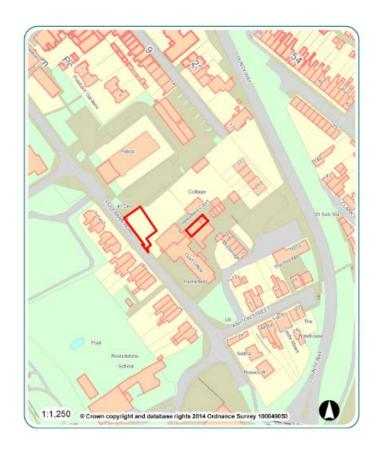
| Ref | Location | Severity | Date | Description |
|-----------|---|-----------------------------|-------------------------------------|--|
| 26627/16 | A3098 Leigh Rd junction with Eden Vale Road | 1 Slight | Fri 25/03/16 09:36, Light/Dry | Multi-car collision as one vehicle took evasive action to avoid an emerging vehicle from a side road. |
| 369579/14 | A350 200m south of the Hospital Rd/Leigh Rd Junction | 1 Slight | Weds 30/04/14, 15:28, Dry/Light | Car slowed and indicated to reverse into a driveway when the vehicle behind failed to stop on time and shunted the rear of slowing vehicle ahead. |
| 80093/11 | A350 Warminster Rd outside the "Peugeot" garage | Slight (Pedestrian) | Thurs 15/09/11 14:50, Dry/Dark | Pedestrian failed to look properly while crossing the road and walked into the path of an oncoming vehicle. |
| A1479/11 | A350 Warminster Rd outside the "Total" garage | Slight (Motorcyclist) | Weds 16/11/11 19:30, Wet/Dark | Driver failed to look properly and pulled out of the side road into the path of a motorcyclist travelling along the A350. |
| A1479/11 | A350 Warminster Rd/Haynes Rd r'abt | 1 Slight | Weds 16/11/11 19:30, Wet/Dark | Driver attempted to undertake a right- turning vehicle while negotiating the roundabout causing a nearside collision. |
| 13124/14 | A350 Warminster Rd/Haynes Rd r'abt | 1 Slight | Thurs 15/09/11 14:50, Dry/Dark | Car ran into the rear of stationary vehicle which was waiting to enter the roundabout. |
| 56372/13 | A350 Warminster Rd/Haynes Rd r'abt | 1 Slight | Mon 17/06/13 09:00, Dry/Light | Car ran into the rear of stationary vehicle which was waiting to enter the roundabout. |
| 57219/15 | A350 Warminster Rd/Haynes Rd r'abt | 2 slight | Sun 28/06/15, 14:40, Light/Dry | Van failed to give way on entry to a roundabout |
| 30082/16 | A350 Warminster Rd/Haynes Rd r'abt | 2 slight | Weds 06/04/16 14:15, Light/Dry | Elderly driver reversed into a vehicle waiting behind after initially pulling forward onto the roundabout junction. |
| 95970/11 | A350/B3097 (Station Rd/Haynes Rd) r'abt | 1 Serious (Motorcyclist) | Tues 01/11/11 15:30, Dry/Dark | Motorcyclist turning right at the roundabout cut across the path of a circulating vehicle causing a nearside collision. |
| A5611/12 | A350/B3097 (Station Rd/Haynes Rd) r'abt | 1 Slight (Pedestrian) | Weds 21/11/12 09:50, Wet/Dark | Vehicle struck a pedestrian waiting the central refuge island while crossing the road. |
| 55593/13 | A350/B3097 (Station Rd/Haynes Rd) r'abt | 2 Slight | Fri 14/06/13 14:59, Dry/Light | Vehicle failed to stop on time in a slow moving traffic and shunted the rear of the vehicle in front. |
| B0318/13 | A350/B3097 (Station Rd/Haynes Rd) r'abt | 1 Slight | Mon, 18/11/13 16:05, Wet/Light | Car ran into the rear of stationary vehicle which was waiting to enter the roundabout. |
| 06631/13 | A350/Orchard Rd r'abt | 1 Slight | Mon 21/01/13 18:30, Wet/Dark | Car shunted the front vehicle while waiting in a slow moving traffic approaching the roundabout. |
| 56372/13 | A350/Orchard Rd r'abt | 1 Slight | Mon 17/06/13 09:00, Dry/Light | Vehicle failed to stop on time in slow moving traffic and shunted the rear of vehicle in front. |
| 91525/14 | A350/Orchard Rd r'abt | 1 Slight | Fri 10/10/14, 19:15, Dark/dry | Vehicle failed to give way on entry to a roundabout |
| 56408/14 | A350100m south Hospital Rd/ Leigh Rd Junction | 1 Serious (Pedestrian) | Sat 21/06/14, 16:45, Dry/Light | Pedestrian on pavement has overbalanced into carriageway and struck by approaching traffic. |
| A0987/14 | Eden Vale Rd, 10m Nw Of Springfield Rd | 1 Slight (Child) | Tues 11/11/14, 08:25, Light/Wet | 15 year old pedestrian hit whilst crossing on the zebra crossing |
| 29186/13 | The Butt/Orchard Rd Junction | 1 Serious (Pedestrian) | Weds 27/03/13, 18:15, Dry/Light | 13 year old child ran into the junction without looking properly and collide with the on- coming traffic sustaining a serious injury. |
| 14944/14 | The Butt/Kendrick Close | 1 Slight (Motorcyclist) | Thurs 13/02/14, 16:54, Wet/Light | Right turning vehicle pulled out of the junction without looking properly and drove into the path of the approaching traffic. |

7b) 15/03120/FUL - Rosefield House Polebarn Road Trowbridge

Proposed change of use of existing Stable Block at the rear of Rosefield House to form 2 residential units and proposed erection of two-storey side extension to form additional 1 residential unit

Recommendation Approval

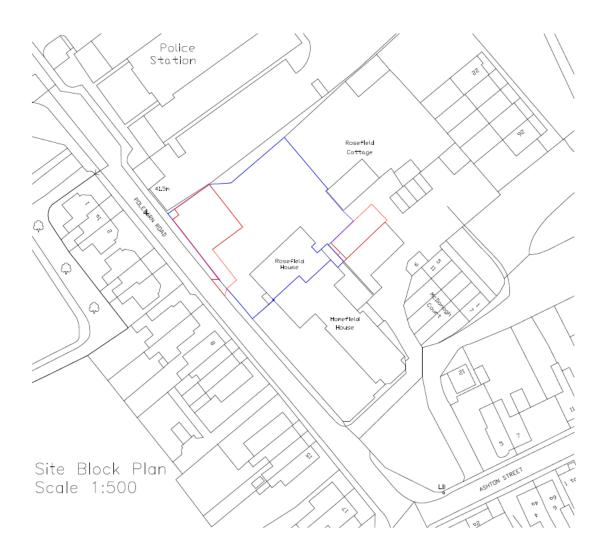
Page 46



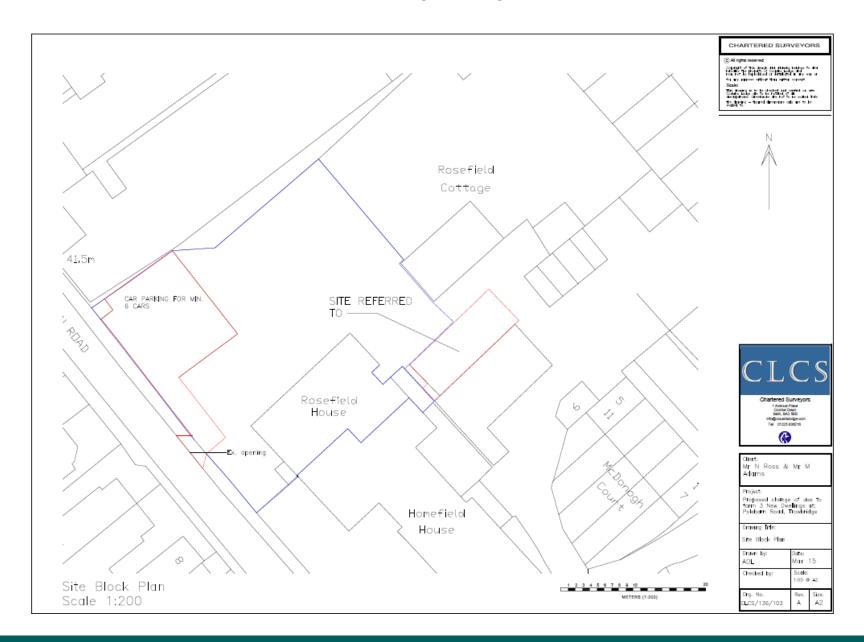


Site Location Plan Police Station Rosefield House

Block Plan



Access and Parking arrangements



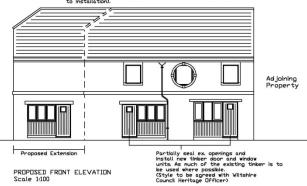


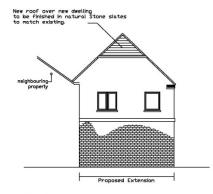
(C) All rights reserved

Copyright of this design and drawing belongs to and remains the property of Cousins Lodge and may not be reproduced or distributed in any way or

This drowing is to be checked and verified on site. Cousins Lodge are to be notified of all discrepancies. Dimensions are not to be scaled from the drowing – figured dimensions only are to be worked to.

NOTE: Secondary glazing to be added to existing window units (Details to be agreed with Wiltshire Council prior to installation).





Proposed Extension PROPOSED REAR ELEVATION Scale 1:100

Adjoining

Property

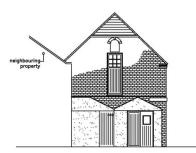
PROPOSED FRONT ELEVATION Scale 1:100

Page

50



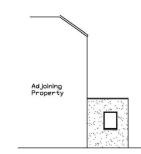
EXISTING FRONT ELEVATION Scale 1:100



EXISTING SIDE ELEVATION Scale 1:100

PROPOSED SIDE ELEVATION

Scale 1:100



EXISTING REAR ELEVATION Scale 1:100

Rev 'A' - Oct 2015 Notes amended as per Heritage Officer instructions



Client:

Mr N Ross & Mr M Adams

Project:

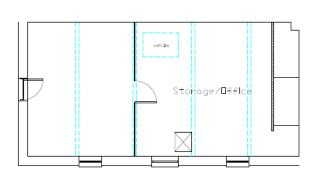
Proposed change of use to form 3 New Dwellings at: Polebarn Road, Trowbridge

Drawing Title: Existing and Proposed Elevations

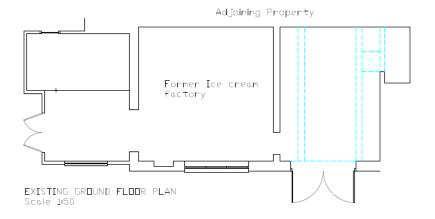
| Drawn by: ADL | Date: Mar 15 | | |
|------------------|-----------------|-------|--|
| Checked by: | Scale: | | |
| Drg. No. | Rev. | Size. | |

METERS (1:100)

Existing floor plans



EXISTING FIRST FLOOR PLAN Scale 1:50





CHARTERED SURVEYORS

Consequences and the state tentage to the property of the design tentage that the state of the s

© All rights reserved

| Client: Mr N Ross & Mr M Adigms | | | | | |
|--|---|--|--|--|--|
| Project: Proposed change of use to form 3 New Dwellings at: Polebarn Road, Trowbridge | | | | | |
| Drawing Title: Existing Floor Pl | Draving Title: Existing Floor Plan Layouts | | | | |
| Drawn by: ADL | Date: Mar 15 | | | | |
| Checked by: | Scale: 1:50 @ A2 | | | | |
| | Rev. Size. | | | | |
| Drg. No. | 156A 2456 | | | | |

Proposed floor plans



















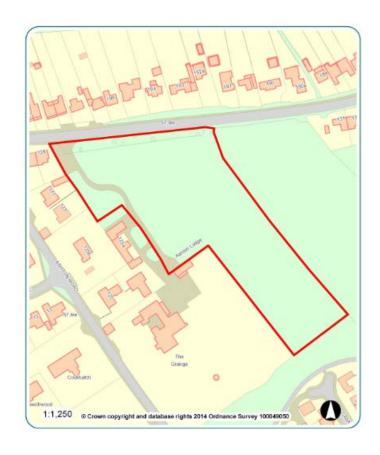


7c) 16/01633/OUT - Land at The Grange Devizes Road Hilperton

Erection of up to 26 dwellings - outline application: all matters reserved other than access

Recommendation Approval

Page 55





Site Location Plan



Site constraints and design concepts

The green - public open space but with prickly

GREEN BUT SLIGHTLY MORE INFORMAL

LAYOUT - THE ACCESS LANE CAN BE

DRIVEWAY AS LESS THAN 5 HOUSES.

NARROWER, PRIVATE SHARED

Ditch/hedge/east boundary - mir. 3m wide wildlife corridor (also acts as maintenance access - gated for security) inside existing hedge and ditch (which need to be renovated/repaired) - strip not to be owned by individual plots (ie, public or management company ownership), but fences to be low/open texture to allow visual connection (deters rubbish dumping)

Badger setts - very difficult (perhaps

BETTER THAN INDIVIDUAL GARAGES OR

SEPARATE CAR PARK, GIVES WIDTH TO

STREET FOR APPROPRIATE VISUAL

STYLE (REF. VILLAGE DESIGN

STATEMENT).

Frontage zone – existing planting is inherent part of character of the road – needs to be keptlen-ranced – allow 6m strip with native species shrubs/small trees (shading not a problem) – 8m to nearest building. All existing trees (7) are in inferior or even unsrable condition – replace under renewal strategy based on arboricultural advice, ensuring that there are suitable positions where buildings are at least 8-10m away to allow scope for full growth

Access — moved to allow 2.4 x 30m visibility splay (satisfactory for low speeds/volumes on road) — existing low rubble stone wall rebuilt along splay line re-using stone - moving also allows houses on both sides to give feeling of "village street"

Existing terrace of cottages – have an attractive arts and crafts style (although Hilperton Village Design Statement notes them as C18] –steep gables and stone surround casement windows with roughcast render between – visually these form the start of the village riself.

Conservation Area boundary — is along this boundary so effect on setting needs careful — consideration (must enhance/preserve character/appearance etc) — Certainly the boundary position here is due to desire to include the C18 cottages — setting from the road defined by the green frontage and low stone wail — from within the site defined by stone wail and buildings on approach to The Gables — housing on the "street" could take the attractive cottages as design precedent—if well designed, will be an appropriate new edge to the village.



Narrowness of site here requires close

South boundary - Scrubby/boggy zone

491.01A

May 2014

Chartered Architect

LAND AT THE GRANGE DEVIZES RD HILPERTON

Glen Avon Lodge 8 Sion Road Bath BA1 5SG


Tel./fax. 01225 445424 rgwagstaffe@f2s.com

RICHARD WAGSTAFFE RIBA



Landscape strategy plan









Page 63








































Page 77

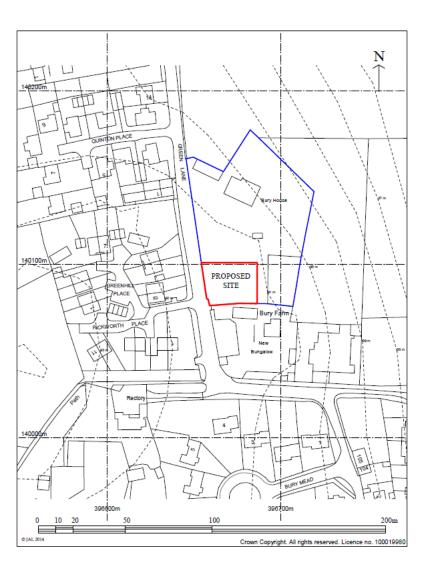
7d) 16/06505/OUT - Land South Of Bury House Green Lane Codford Outline application for the erection of one detached dwelling Recommendation Approval



Site Location Plan

Aerial Photography

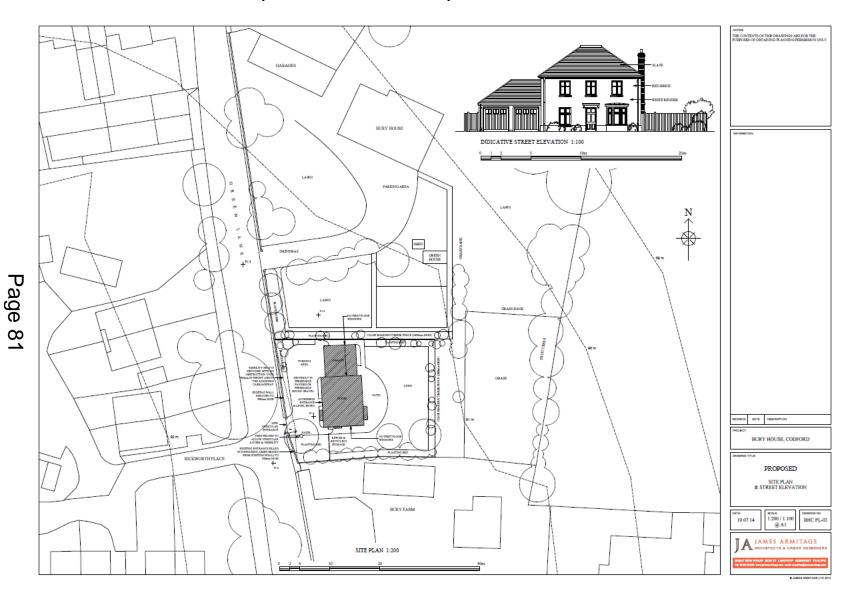
Site Location Plan



Existing site plan



Proposed illustrative plan and elevation









Corner of Green Lane



Rickworth Place (opposite proposed access)



Rickworth Place



Looking South on Green Lane (Bury House on the left)



Properties located on New Road












Within the site – looking towards Bury Farm






Looking towards Bury House









Western Area Planning Committee

28 September 2016